
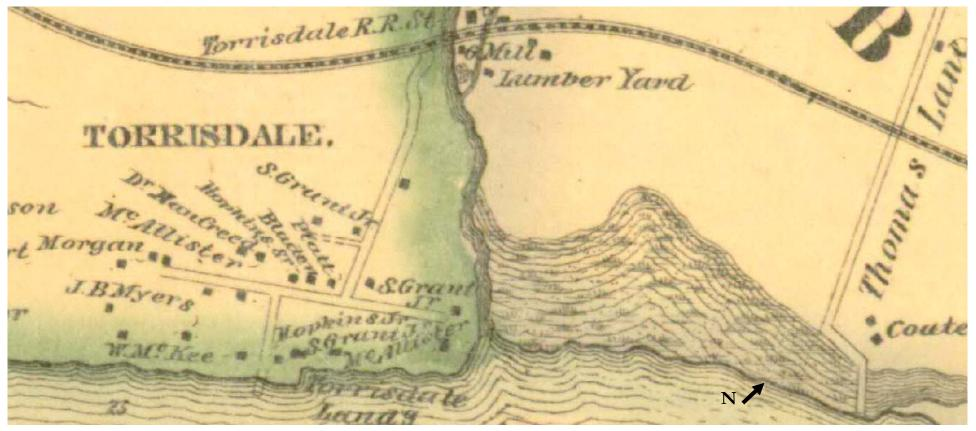


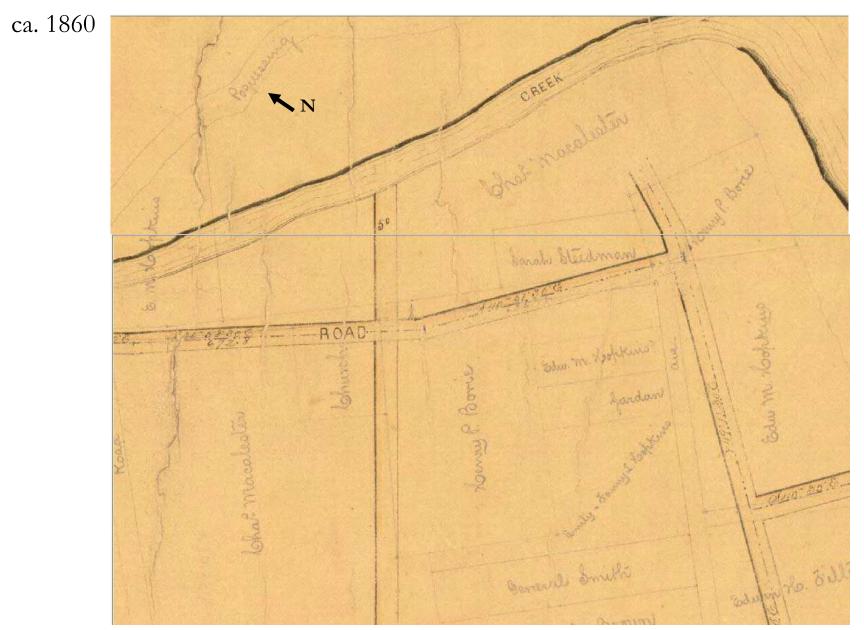
Detail, A Map of the County of Philadelphia from Actual Survey, Charles Ellet, Jr. Courtesy www.philageohistory.org



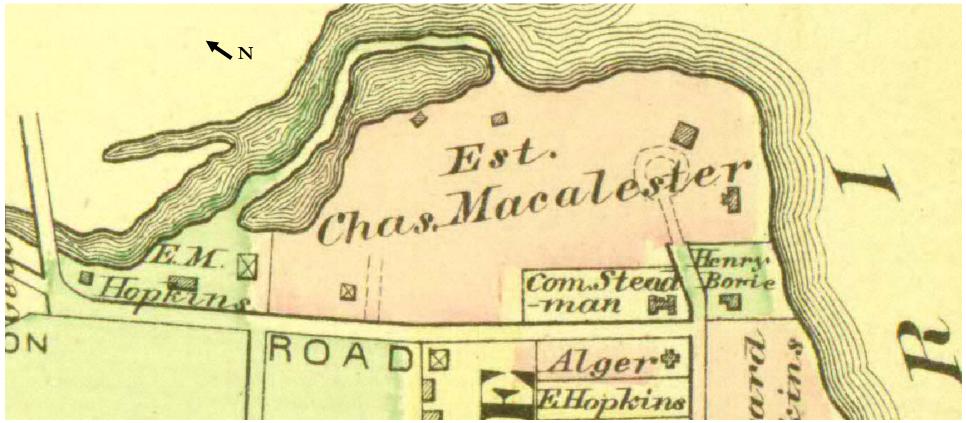
Detail, Plan of the Township of Lower Dublin, J. C. Sidney. Courtesy www.philageohistory.org



Detail, Plate 25, Atlas of the City of Philadelphia, Samuel L. Smedley. Courtesy www.philageohistory.org




Detail, Plan of a Portion of 23rd Ward Lying between Pennypack Creek and Poquessing Creek east of Bristol Turnpike, Isaac Shallcross. Courtesy www.philageohistory.org




Detail, Plate M, City Atlas of Philadelphia, Vol. 3, 23rd Ward, G. M. Hopkins. Courtesy www.philageohistory.org



Glengarry Gate House and adjacent entrance, n.d. (Macalester period). Macalester album reproductions, Glen Foerd collection.



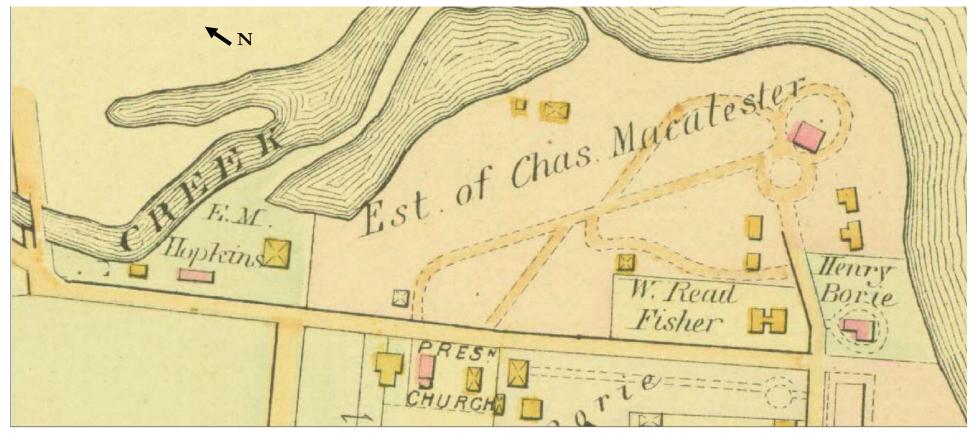
Detail, Glengarry, William H. Rease, n.d. Collection Glen Foerd.



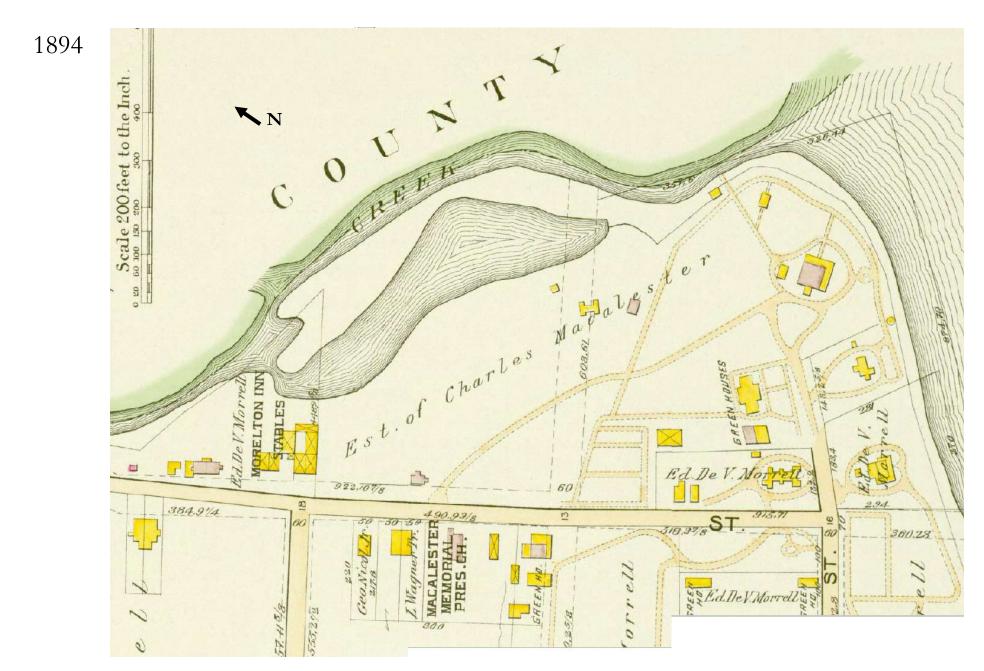
View of Wodenethe, on the Hudson, from A. J. Downing, A Treatise on the Theory and Practice of Landscape Gardening, Adapted to North America, 1856 edition



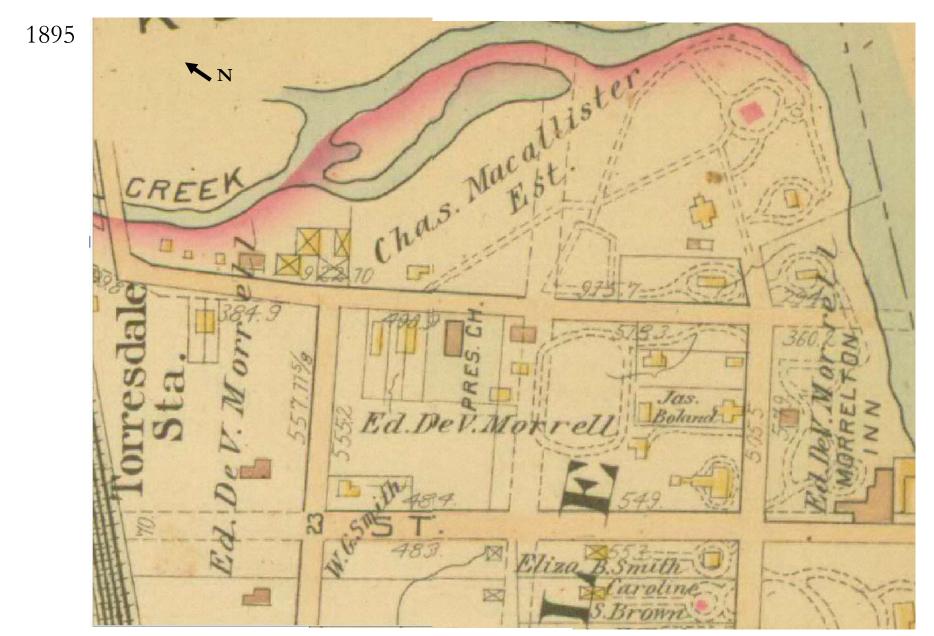
View of Blithewood on the Hudson, from A. J. Downing, A Treatise on the Theory and Practice of Landscape Gardening, Adapted to North America, 1856 edition



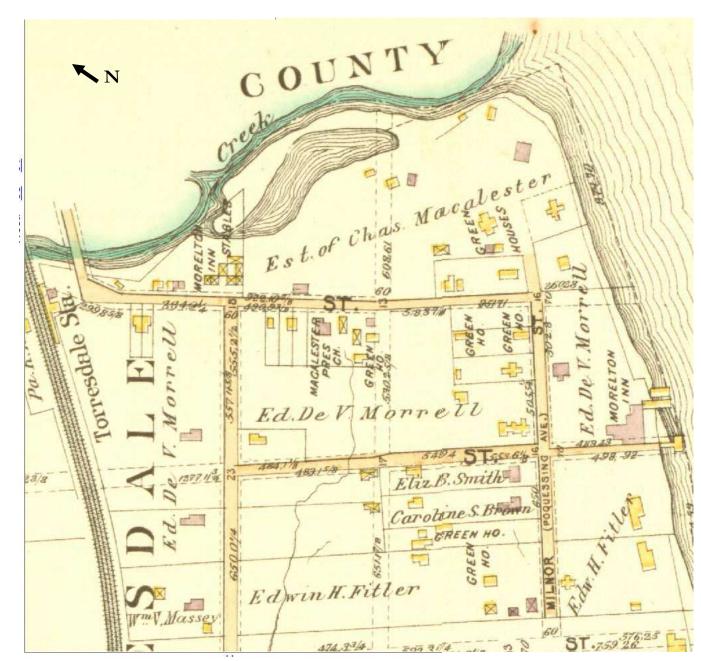
Detail, Plate 16, Atlas of the City of Philadelphia, 23rd Ward, G. M. Hopkins, C.E., 1887. Courtesy www.philageohistory.org



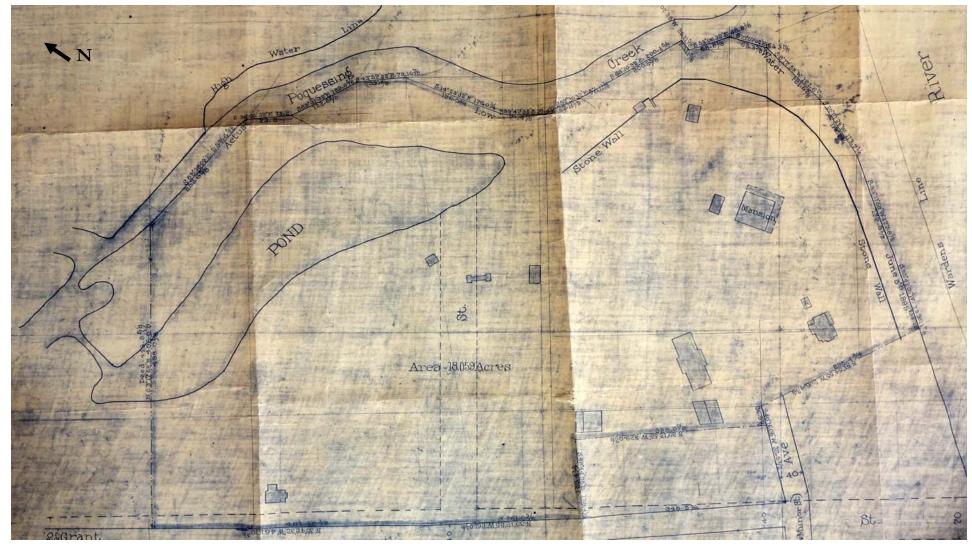
Detail, Plate 15, Atlas of the City of Philadelphia, 23rd & 35th Wards, G. W. and W. S. Bromley. Courtesy www.philageohistory.org




Detail, Plate 48, Baist's Property Atlas of the City and County of Philadelphia, Penna. Complete in One Volume., G. W. Baist. Courtesy www.philageohistory.org



Detail, Plate 49, Atlas of the City of Philadelphia, Complete in One Volume, George W. and Walter S. Bromley. Courtesy www.philageohistory.org



Detail, Plan of Property Surveyed by Robert H. Foerderer, Torresdale, Thirty Fifth Ward Philadelphia, Collection Glen Foerd.



Greenhouses near south entrance to property, n.d. (Macalester period). Macalester album reproductions, Glen Foerd collection.



Water tower, Glengarry, n.d. (Macalester period). Macalester album reproductions, Glen Foerd collection.



Gas House before conversion to cottage, n.d. (Macalester period). Macalester album reproductions, Glen Foerd collection.



Boathouse, 1989. Scan of 35 mm slide, Glen Foerd collection.



Entry portico on land side front of Glengarry, n.d. (Macalester period). Macalester album reproductions, Glen Foerd collection.



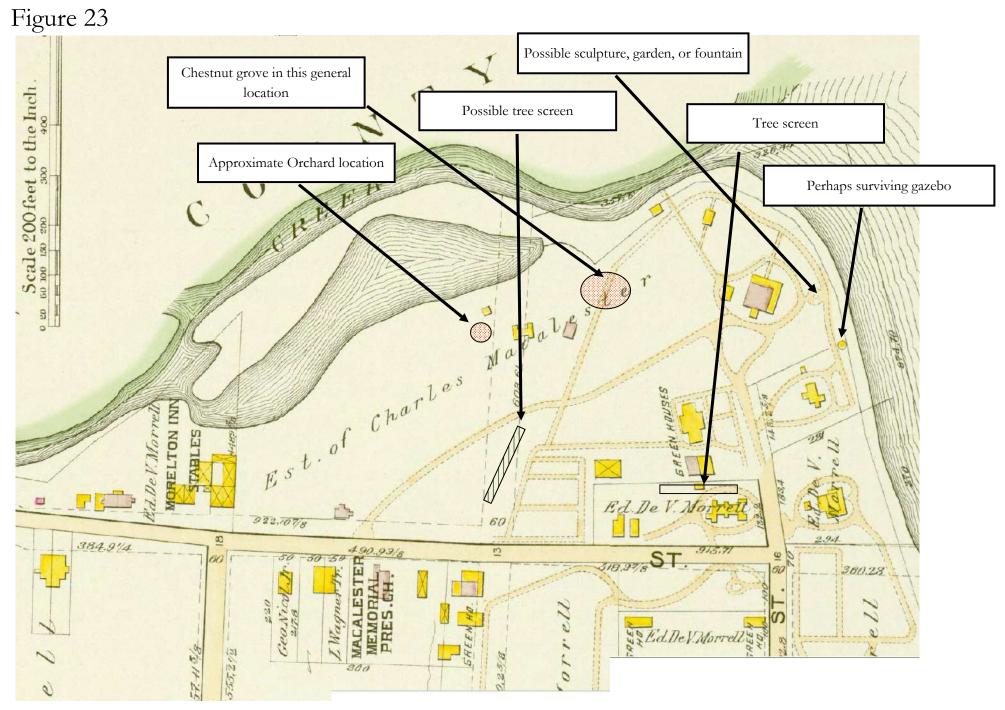
Detail, view of southeast side of building, looking southwest, n.d. (Macalester period). Macalester album reproductions, Glen Foerd collection. The larger greenhouse is visible in the background.



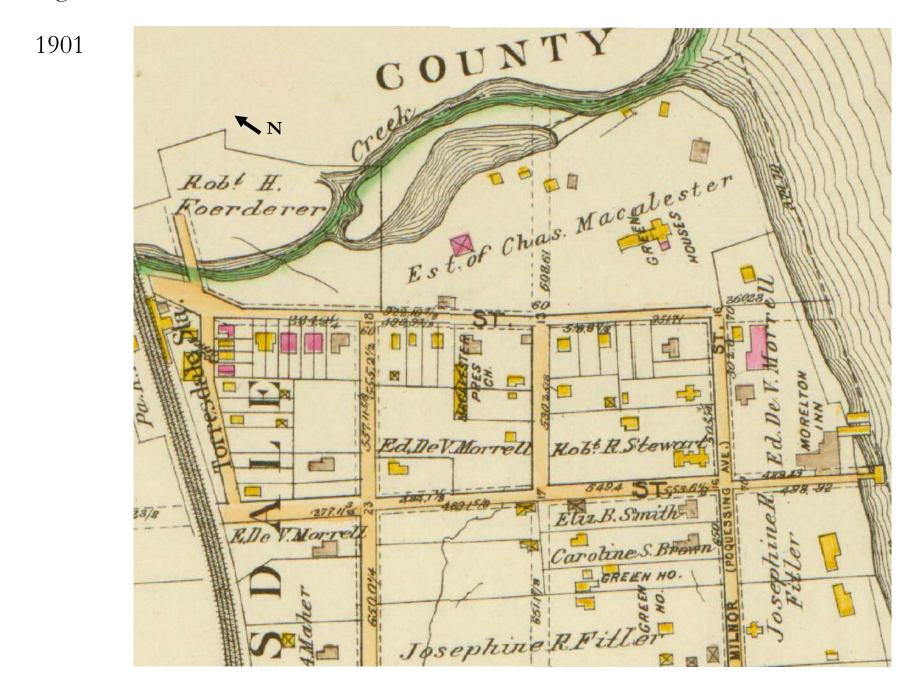
Detail, view of southeast side of building, looking northeast, n.d. (Macalester period). Macalester album reproductions, Glen Foerd collection.



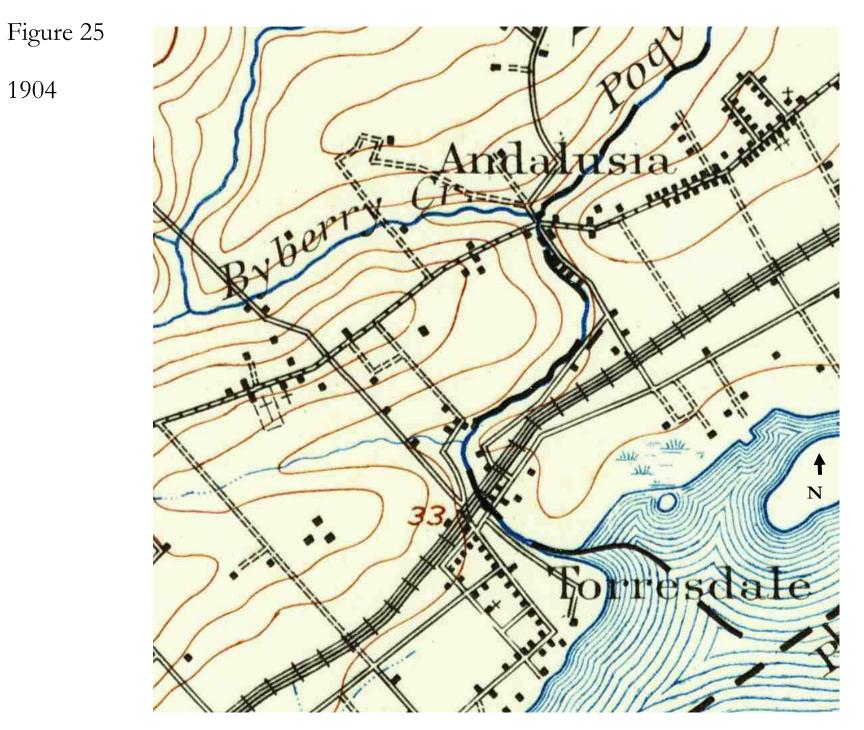
Entry portico on land side front of Glengarry , n.d. (Macalester period). Macalester album reproductions, Glen Foerd collection.



1894 Bromley map, showing possible and documented locations of Macalester era plantings and features not otherwise mapped.




Detail, Plate 49, Atlas of the City of Philadelphia, Complete in One Volume, George W. and Walter S. Bromley & Co. Courtesy www.philageohistory.org



Detail, USGS Pennsylvania-New Jersey Burlington Quadrangle.

ca. 1901





Elevations for Foerderer greenhouses, Glen Foerd Collection. The "East Elevation" range stood on the site of the later dogwood allée.

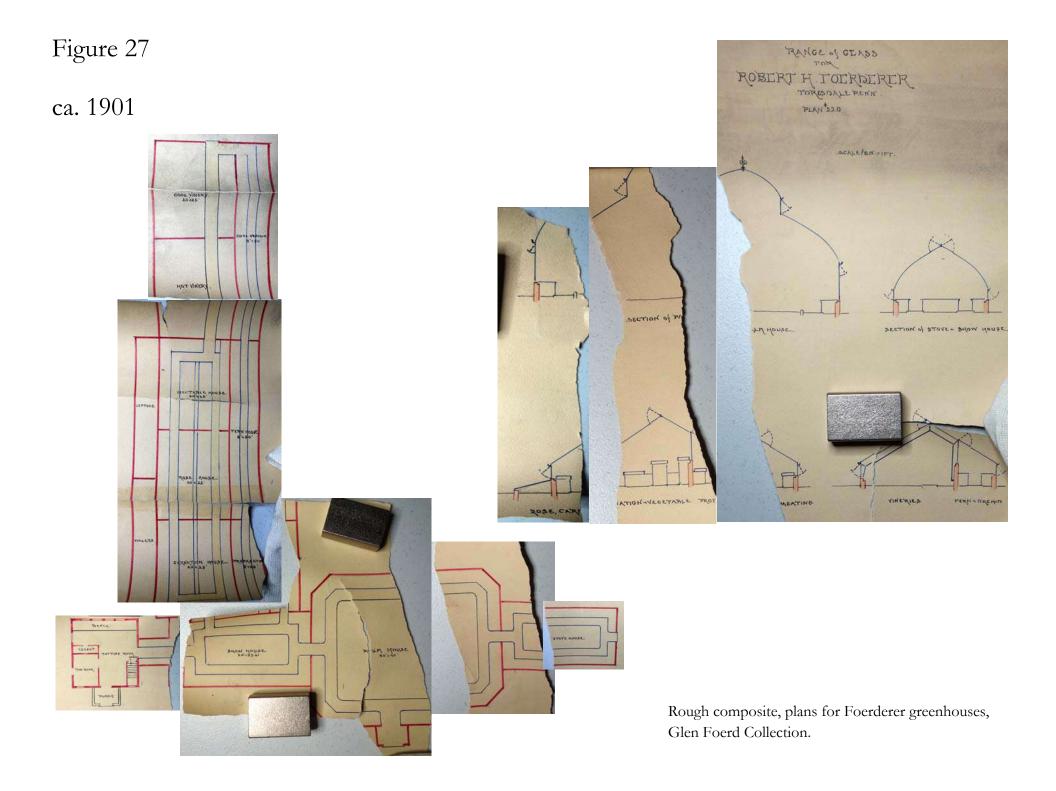


Figure 28




View of Glen Foerd main house from the south, looking north at the southeast and southwest elevations, n. d. Glen Foerd Collection.

Figure 29



View of Glen Foerd main house from the south, looking north at the southeast and southwest elevations, n. d. Glen Foerd Collection.



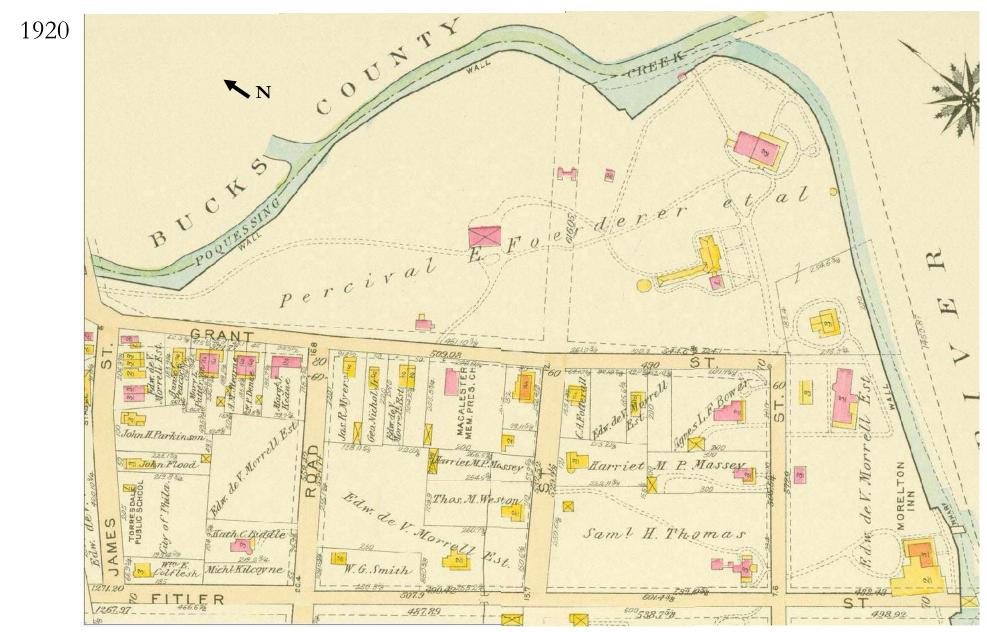
Views of Glen Foerd north entrance gate, Philadelphia City Archives, courtesy www.phillyhistory.org



View of northeast edge of Glen Foerd property, showing viewing platform and entrance drive, n. d. Glen Foerd Collection.



View of the Poquessing entrance drive and platform, looking toward former State Road bridge, 1933, William F. Suplee. Glen Foerd Collection.



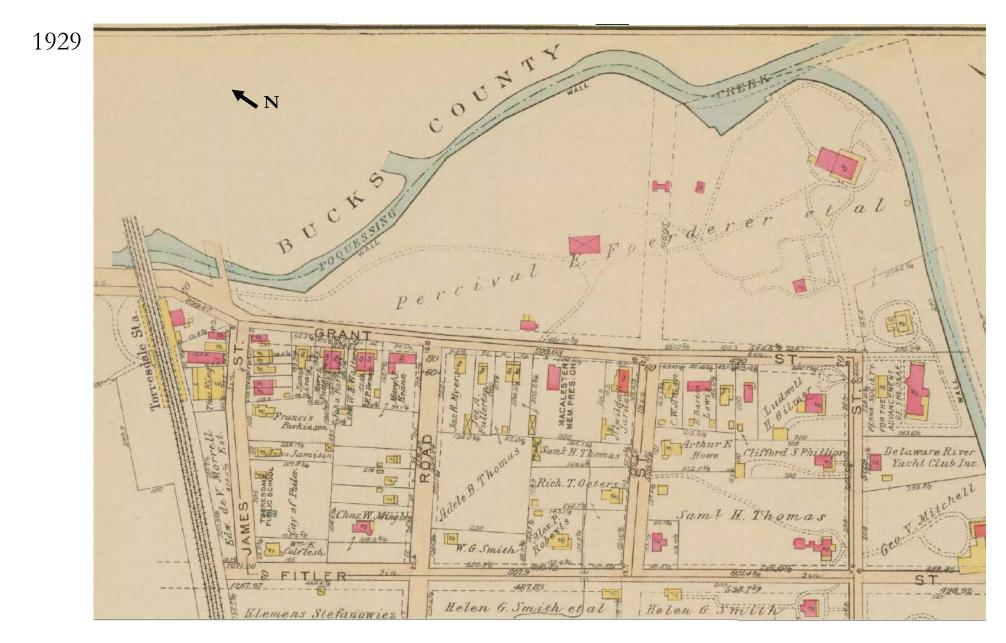
Detail, Plate 29, Atlas of the City of Philadelphia, 23rd & 41st Wards, George W. and Walter S. Bromley & Co. Courtesy www.philageohistory.org

1940


N



Detail, 1940 USDA Aerial photograph. Source: Historicaerials.com



Detail, Plate 29, Atlas of the City of Philadelphia, 23rd & 41st Wards, George W. and Walter S. Bromley & Co. Courtesy www.philageohistory.org



```
Figure 37
```




View of the house from the lily pond, n.d.. Glen Foerd Collection.



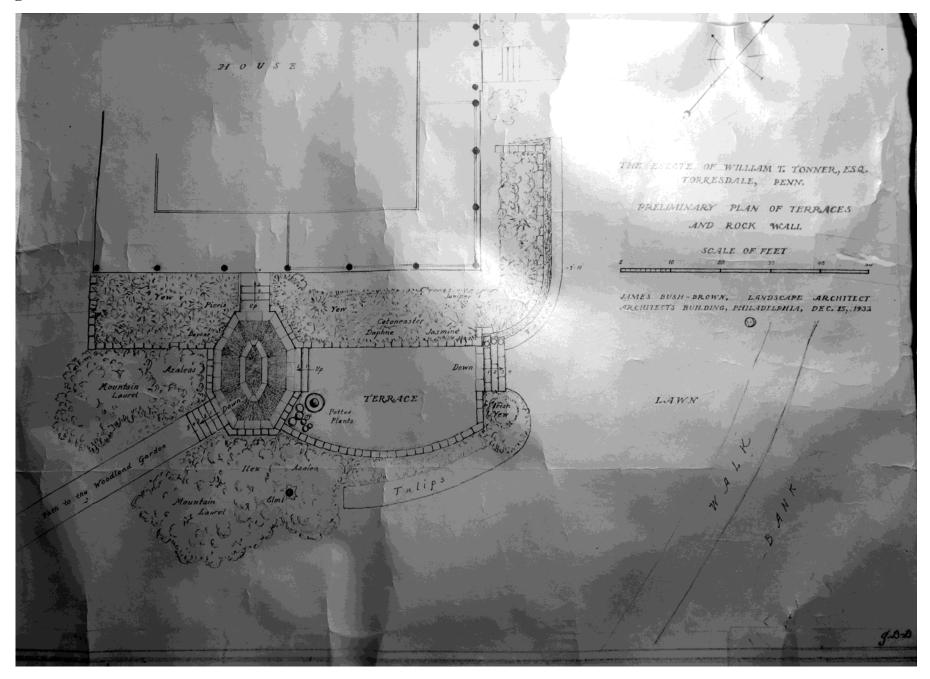
Lily Pond, ca. 1928-1988. Glen Foerd Collection.



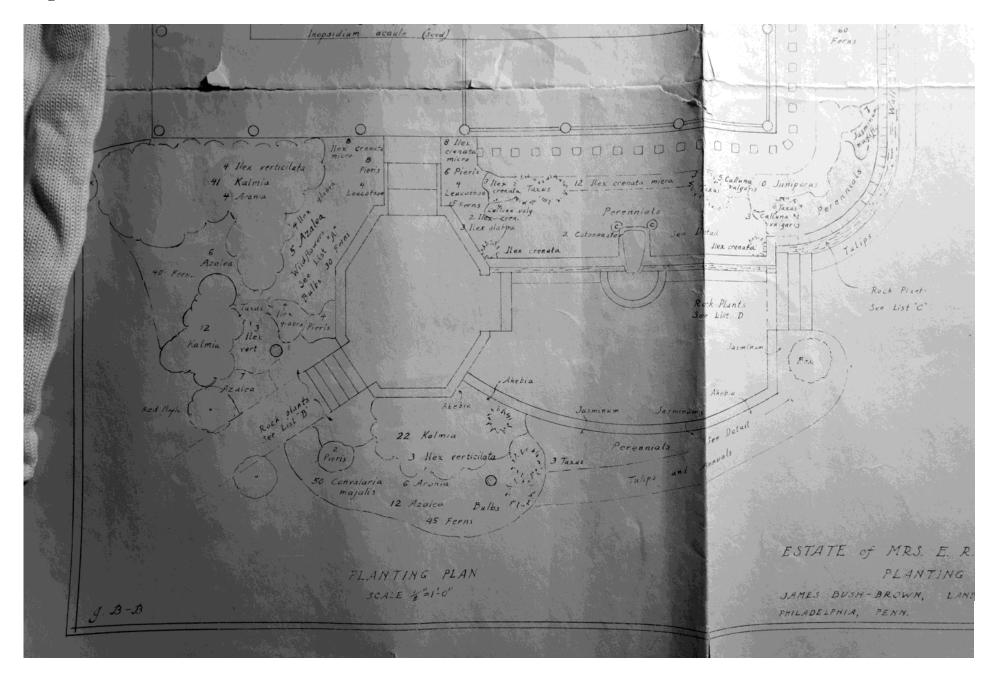
Lily Pond, ca. 1928-1988. Glen Foerd Collection.



Lily Pond, ca. 1968, and ca. 1975-1980. Glen Foerd Collection.



Detail, Bush-Brown plan for terrace gardens, 1932. Glen Foerd Collection.



Detail, Bush-Born planting plan for terraces. Glen Foerd Collection.


Figure 43



Bush-Brown terrace, 1933, William Suplee. Glen Foerd Collection.



Bush-Brown terrace, 1933, William Suplee. Glen Foerd Collection.



View from Bush-Brown terrace to Woodland Walk. Glen Foerd Collection.




View of Woodland Walk looking toward Bush-Brown terrace, with Nadia statue at right. Glen Foerd Collection.

```
Figure 47
```



Pedestal on stone platform, woodland walk garden, in 1976, and 1975, respectively. Glen Foerd Collection.












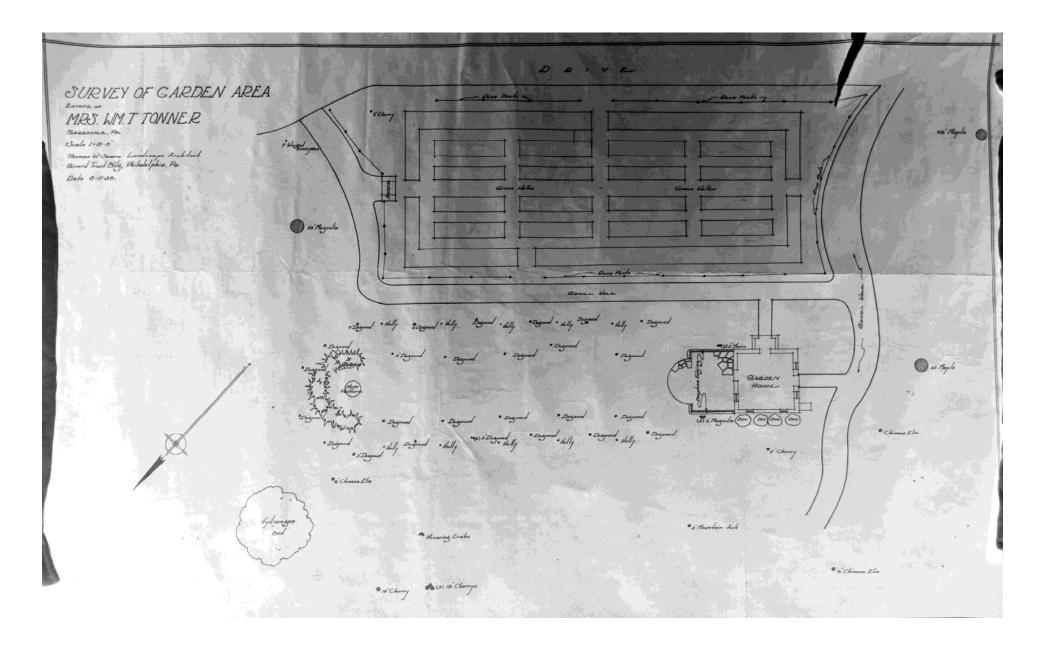
Bush-Brown terrace, 1970s. Glen Foerd Collection.



Woodland walk, 1968 to late 1970s. Glen Foerd Collection.



James Bush-Brown dogwood allée perspective, print, n.d., Glen Foerd Collection.



Thomas Sears existing conditions survey of rose garden and dogwood allée, 1938. Glen Foerd Collection. Blue print inverted to white ground.

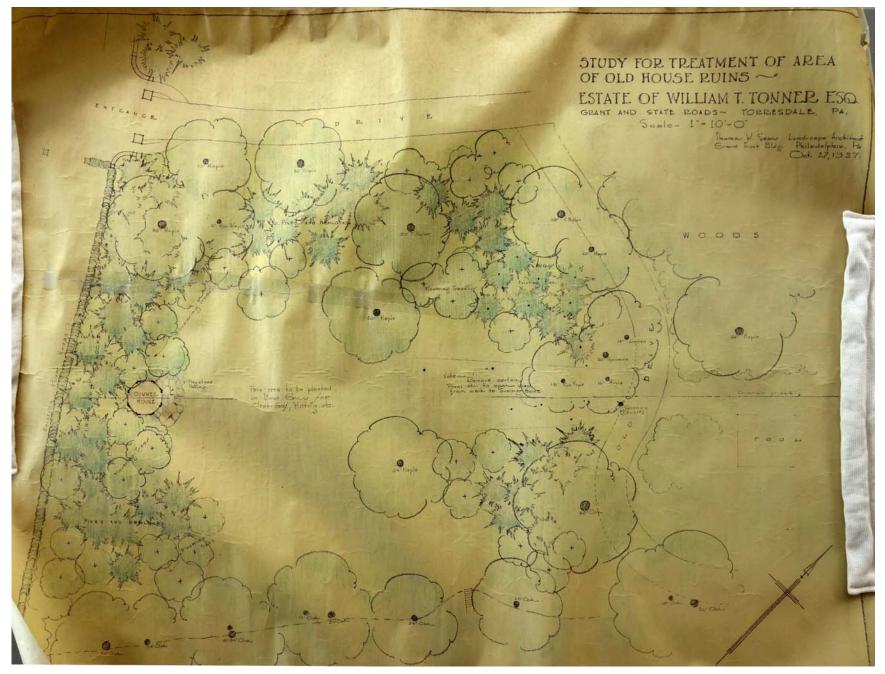




1973 and ca. 1970s image of Nydia at the end of dogwood allée. Glen Foerd Collection.



The garden house in the 1930s, showing new terrace. Glen Foerd Collection.



Sears study for southwest lot. Glen Foerd Collection.




Sears study for summer house for southwest lot. Glen Foerd Collection.

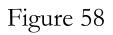


Observation Tower and adjacent drive. Glen Foerd Collection.

```
Figure 57
```



View of drive near observation tower, ca. 1974 and ca. 1976. Glen Foerd Collection.





View of drive to carriage house, ca. 1970s. Glen Foerd Collection.



Stag and doe and fawn sculptures adjacent to house, ca. 1970s. Glen Foerd Collection.



Images of Glen Foerd landscape. Lower left—1968. All others, ca. 1970s. Glen Foerd Collection.